Pykes Creek Reservoir boating

Recreational facilities

There is no entry fee into Pykes Creek Reservoir. Picnic areas cannot be reserved.

All of our recreational facilities including Pykes Creek Reservoir have a carry-in carry-out policy, meaning any litter you bring with you must be taken home with you.

Certain activities are prohibited at our reservoirs and recreational areas to protect water quality and the environment. These include stalls and markets, horse riding, abseiling, shooting, archery, paraflying, construction of jetties / pontoons and aircraft landing on the water without written permission.

All native animals and plants are protected by

Visitor conduct

For the safety and comfort of all visitors. please:

- consider your fellow guests and keep noise to a minimum
- obey all signs and notices
- comply with directions of SRW officers and security personal
- keep picnic areas and BBQ's clean
- keep within the speed limits
- use toilet facilities provided.

Fires prohibited


As part of its commitment to adopting the best environmental practices, SRW prohibits fires at all of its recreational areas at all times.

More information

For more information contact us at 1300 139 510 or visit www.srw.com.au







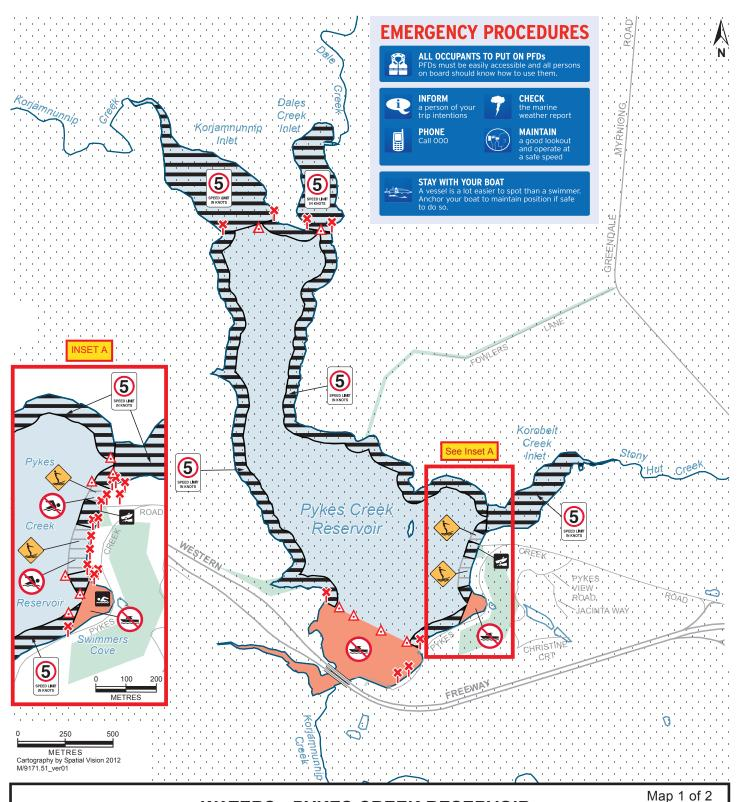






www.srw.com.au



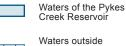




Waterway Manager - Southern Rural Water (Ph. 1300 139 510)



those specified in



Schedule 41



Speed Limit Zone



Waters where vessels are prohibited



Special Use Area



No Boating



No Swimming



Buoy



Sign / Post / Beacon



Water Skiing (Access Lane)



Boat Ramp











A person must not operate a vessel on the waters of the Pykes Creek Reservoir at a speed exceeding 5 knots -

(a) within 50 metres of the waters edge; or

(b) within 50 metres of a fixed or floating structure in or on the water - except in an access lane

Disclaimer: This map details the local vessel operating and zoning rules in place for the Pykes Creek Reservoir and should be used in conjunction with the Vessel Operating and Zoning Rules (Schedule 41) available at www.transportsafety.vic.gov.au. Map users should be aware that the rules are subject to change this map should not be used for navigational purposes



Surveyed October 2011 Basemap © State of Victoria